#### Appendix: Photographs Cuestra Dr. 11 Fallen Leaf Ln. 19 Giralda Dr. and Sunshine Dr. 21 Grant Rd. near Foothill Expy. 22 Heritage Ct. 23 W. Homestead Rd. and Fallen Leaf Ln. 24 Jordan Ave. 25 Loma Prieta Ct. 28 Payne Dr. 42 Pine Ln. 44 S. Springer Rd. & Rosita Ave. 50 Sierra Ventura Dr. and Stonehaven Dr. 54

Springer Tr. to Mills Ave	55
Stagi Ln., Quinhill Ave., Anita Ave., & Border Rd	
Summerhill Ave. and S. El Monte Ave.	58
Sunshine Dr	59
Tyndell St	60
Vineyard Dr. and Deodora Dr	61
Viola Pl	62
W. Edith & N. San Antonio Rd.	63

### Arboretum Dr.



Facing northeast on the corner of. Sequoia Dr & Arboretum Dr.



Close-up of inlet (previous picture)



Facing northwest on the corner of Sequoia Dr.& Arboretum Dr.



Facing west, looking uphill at Sequoia Dr.



Facing north on Arboretum Dr. towards Foothill Expy.

### Berry Ave. to Golden Way



Facing east at the intersection of Riverside Dr. & Berry Ave.



Facing south on the corner of S. Springer Rd. & Berry Ave.



Facing southwest on Berry Ave., near the intersection with Brentwood St.



Facing northeast on Berry Ave.



Facing southeast on Berry Ave., looking at Golden Way



Facing southeast on Golden Way, near Altos Oaks Dr.

### **Carnation Ct.**



Facing east on University Ave., near the corner of Catalina Ct.



Facing northeast on Carnation Ct.



Facing northeast on Carnation Ct.



End of Carnation Ct.



Facing southwest on Carnation Ct. towards University Ave.

# Catalina Ct.



Facing east at the end of Catalina Ct.



Fast east, drain under truck in previous picture



Facing southeast at the end of Catalina Ct.



Facing north at the end of the Ct.



Facing west on Catalina Ct. towards Vera Ave.

# Covington Rd.



Facing east on Covington Rd., creek.



Facing east on Covington Rd., drain on the south side of creek.



Facing east on Covington Rd., drain on the north side of creek.



Intersection of Covington Rd. & Echo Dr.



Facing northwest, drain on Covington Rd. near the intersection with Campbell Ave.



Facing east on Campbell Ave. looking down Covington Rd.



Facing north, drain on the corner of Campbell Ave. & Covington Rd.



Facing northwest on Covington Rd.



Facing south on corner of Covington Rd. & Parma Way.

# Cristo Rey Pl.





Facing south on Cristo Rey Pl.



Inlet at bottom of Cristo Rey Pl.

Construction near inlet



Facing north on Cristo Rey Pl.

#### Cuestra Dr. and Gabilan St.



Facing southwest at the intersection of Gabilan St. & Cuestra Dr.

Facing northwest at the intersection of Gabilan St. & Cuestra Dr.



West of Gabilan St. on Cuestra Dr., inlet (facing north)



West of Gabilan St. on Cuestra Dr., inlet (facing south)



Facing west at the intersection of Gabilan St. & Cuestra Dr.

### Cuestra Dr.



Facing west on Cuestra Dr. towards Campbell Ave.



Facing west on Cuestra Dr. at the intersection with Campbell Ave.



Facing west, after the intersection with Campbell Ave.



Facing east, at the intersection of Campbell Ave. & Cuestra Dr.,



Facing south looking down Campbell Ave.

### Dallas Ct.



Facing south, looking into Dallas Ct.



Inlet hidden by ivy, inlet not visible in the picture to the left.



Facing east, at the intersection of Fremont Ave. & Dallas Ct.



Facing north on Dallas Ct. towards Fremont Ave.

# Delphi Ct.



Facing southeast at the end of Delphi Ct.



Facing west towards Delphi Cir.



Facing west at the intersection with Delphi Cir. & Delphi Ct.



Facing east looking into the Ct.



Facing southwest at the corner



Facing northwest at the corner

# Deodora Dr., closest intersection is Wimbledon Pl.



Facing south east on Deodora Dr. (inlet in front of the silver car)



Inlet



Inlet



Facing northwest on Deodora Dr.

### Distel Dr.



Facing northeast at the end of Distel Dr.



Facing southwest, from the end of Distel Dr.



Facing east on Distel Dr.



Facing west on Distel Dr.



Facing east at the end of Distel Dr., water tank



Facing northeast at the end of Distel Dr.

Edge Ln. to Seena Ave.



Facing west on Edge Ln. to S. Springer Rd.



Edge Ln. Puddles



Facing east on Edge Ln. to Seena Ave.



On Edge Ln., SD access off to side



Facing north on Seena Ave.



Facing north on Seena Ave.



Facing west, inlet in front of house



Close-up of previous picture



Facing northwest at the corner of Seena Ave. & Covington Rd.



Facing northeast at the corner of Seena Ave. & Covington Rd.



Close-up of drain on the northeast corner of Seena Ave. & Covington Rd.

### El Sereno Ave. and W. Homestead Way



Facing north, view of El Sereno Ave.



Facing northeast down W. Homestead Rd.(towards Fallen Leaf Ln.)



Facing south down W. Homestead Rd., after the turn off from Foothill Expy.



Facing southwest, looking at Foothill Expy.



Inlet close-up. on the turn-off from Foothill Expy. to W. Homestead Rd.

#### Fallen Leaf Ln.



Facing west at the corner of Fallen Leaf Ln. & Louise Ln.



Facing north at the intersection of Fallen Leaf Ln. & Louise Ln.



Facing east at the intersection of Fallen Leaf Ln.. & Victoria Ct.



Facing east at the corner of Fallen Leaf Ln.



Inlet is between two houses (under truck), at the bottom of hill seen directly above.



Facing west, looking up the hill from the inlet shown to the left.

# Fremont Ave., near Manor Way



Facing north on Fremont Ave.



Facing north on Fremont Ave.



Facing east on Fremont Ave.



Facing west on Fremont Ave.

### Giralda Dr. and Sunshine Dr.



Facing east on Giralda Dr., several potholes on street



Facing west on Giralda Dr.



Facing northeast, drain on corner of Giralda Dr.



Facing east on the corner of Sunshine Dr. & S. Springer Rd.



Facing northeast, creek & a drain on Sunshine Dr.



Facing southeast, creek & a drain on Sunshine Dr.

# Grant Rd. near Foothill Expy.



Facing south on Grant Rd. towards Foothill Exwy., with a turnoff for Grant Rd. to the left.



Facing northeast on Grant Rd., there is a slight downward slope



Close-up of vegetation in picture above. Possible drain, very busy street.



Ditch near the turnoff from Foothill Exwy. to Grant Rd.

# Heritage Ct.



Facing north looking at the end of Heritage Ct.



Facing south, looking out from the end of Heritage Ct.



Facing west on Heritage Ct.



Facing east on Heritage Ct.

#### W. Homestead Rd. and Fallen Leaf Ln.



Facing north on W. Homestead Rd. looking at Fallen Leaf Ln..



Facing northeast at Fallen Leaf Ln. & W. Homestead Rd.



Facing west looking at W. Homestead Rd. from Homestead Cir.



Facing south, view of Homestead Cir.



Facing south, view of Homestead Cir. from Fallen Leaf Ln.

#### Jordan Ave.



Facing north on Catalina Way at the intersection with Jordan Ave.



Facing east at the corner of Catalina Way & Jordan Ave.



Facing east, Jordan Ave., turn-off on right is for Delphi Cir.



Facing northeast at the corner of Catalina Way & Jordan Ave.



Facing north at the intersection of Catalina Way & Jordan Ave., drain



Facing southeast, inlet at Delphi Cir. & Jordan Ave.



Facing southwest on Jordan Ave. towards Delphi Cr.



Facing northeast on Jordan Ave. at the intersection with Portola Ct. (right side) & E. Portola Ave. (left side)



Facing southwest at Jordan Ave. & Portola Ct.



Facing northeast at Jordan Ave. & E. Portola Ave.

### Julie Ln. & Ranchita Dr.



Facing west at the Julie Ln. & Ranchita Dr. intersection (looking down Ranchita Dr.)



Facing south on Julie Ln.



Close-up of inlet



Facing west on Ranchita Dr.



Facing east on Ranchita Dr.

# Loma Prieta Ct.



Facing west, from the end of Loma Prieta Ct.

Drain at the end of Loma Prieta Ct.



Court view from drain, only slightly sloped

#### Loucks Ave. to N. San Antonio Rd. to El Camino Real



Facing northeast on Loucks Ave., inlet near shopping center



Facing northeast, corner of Loucks Ave. & N. San Antonio Rd., inlet in front of gas stataion



Facing north, at the corner of Loucks Ave. & N. San Antonio Rd.



Facing north on N. San Antonio Rd.



Facing south, looking down N. San Antonio Rd. from El Camino Real

# Madeline Ct.



End of Madeline Ct.



Facing northeast, drain between 2 houses



Drain from the previous picture - full of leaves



Facing southeast looking out of Madeline Ct.

# Manor Way



Facing north on Manor Way



Facing west on Manor Way



Facing east on Manor Way

### Mercedes Ave. to Loucks Ave. to Los Altos Ave. to Carmel Ct.



Facing north, Mercedes Ave.



Facing north, Del Monte Ave. & Mercedes Ave. intersection




Facing northwest, Paso Robles Ave. & Mercedes Ave. intersection



Facing south, intersection at Loucks Ave. & Mercedes Ave.



Facing northwest, drain at the corner of Loucks Ave. & Mercedes Ave.



Facing southeast, drain at the corner of Loucks Ave. & Mercedes Ave.



Facing southwest on Loucks Ave.



Facing west on Loucks Ave.



Facing west, nearing the intersection of Loucks Ave. & Los Altos Ave.



Facing west, end of Loucks Ave.



Facing southeast on Los Altos Ave., near the corner of Loucks Ave.



Facing west, end of Carmel Ct.

### Milverton Rd.



Facing southeast on Milverton Rd. towards S. El Monte Rd.



Facing northwest on Milverton Rd.



Side view of the street, facing southeast



Side view of the street, facing northwest

### N. Springer Rd. to Ramundo Ave.



Facing west on drain on N. Springer Rd.



Facing north on N. Springer Rd. intersects with Raymundo Ave.



Facing northwest on drain opposite the turnoff for Raymundo Ave.



Facing east on Raymundo Ave.



A drain and inlet on Raymundo Ave.





Facing northeast near the intersection Raymundo Ave. & Mtn. View Ave.



Facing south on Mtn. View Ave. of Ave.



Facing east, creek on Mtn. View Ave.



Facing west, creek on Mtn. View Ave.

#### Oak Ave.





Facing south on Marlborough Ave.



Facing southeast, walking eastbound on Oak Ave.



Facing east, walking eastbound on Oak Ave.



Facing north, after the school



Facing northwest on Oak Ave., after the water tank




On Oak Ave., facing southwest



On Oak Ave., facing northeast



Facing southwest on Oak Ave.



Facing south, at the corner of Ravenswood Dr.



Facing north, at the corner of Ravenswood Dr.



38

### Oakwood Ct.



Facing northwest from the end of Oakwood Ct. to Riverside Dr.



Facing southeast from Riverside Dr. to Oakwood Ct.



Facing south in Oakwood Ct.



Facing north in Oakwood Ct.

## Parma Way & Rosita Ave.





Facing west on Parma Way





Facing east on Parma Way



Facing east on Rosita Ave., at the intersection of Parma Way & Rosita Ave.



Facing west on Rosita Ave.

# Paula Ct.



Facing east, from Paula Ct. to Grants Rd.



Facing southeast on Paula Ct.



Facing east, to Grant Rd.



Facing west, Paula Ct. from Grant Rd.

# Payne Dr.



Facing east on Payne Dr. towards Palton Dr.



Facing west on Payne Dr. towards Oakhurst Ave.



Storm drain on Payne Dr.

## Pepper Dr.






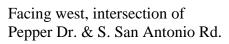
Facing north on Pepper Dr., inlet and close-up





Facing south on Pepper Dr., inlet and close-up







Facing east on Pepper Dr.

### Pine Ln.



Facing east, Pine Ln. & Cherry Ave.




Facing east, on Pine Ln. towards N. San Antonio Rd.



Facing east, on Pine Ln. closer to Tomilea Ct.



Facing southeast on Pine Ln., near Tomilea Ct., drain opposite the Ct.



Facing southwest on Pine Ln. drain



Facing west, on Pine Ln towards Cherry Ave.

## Ranchita Ct.



Facing west in Ranchita Ct.



Facing north, towards Ranchita Dr.



Facing west, on Ranchita Dr.



Facing west, inlet between 2 houses



Facing south, Ranchita Ct., from Ranchita Dr.

#### Robin Hood Dr.



Facing southeast down Robin Hood Dr. There are 2 inlets, one by the truck & one directly opposite that.



Facing southwest on Robin Hood Dr.



Facing southeast on Robin Hood Dr.



Facing northwest on Robin Hood Dr. towards Crooked Creek Dr.

#### S. El Monte Ave. to O'Keefe Ln.



Facing southeast, O'Keefe Ln. to S. El Monte Ave.



Facing southwest, huge puddles on the side of the street on O'Keefe Ln.



Facing northwest on O'Keefe Ln.



Facing northeast on O'Keefe Ln.

#### S. San Antonio Rd.



Facing north on S. San Antonio Rd.



Facing south on S. San Antonio Rd., at the Lyell St. intersection



Facing north on S. San Antonio Rd., after Lyell St. intersection



Facing northwest on S. San Antonio Rd., before intersection with Lyell St.



Facing southeast on S. San Antonio Rd., at the Lyell St. intersection



Facing south on S. San Antonio Rd., after Lyell St. intersection

## S. Springer Rd.



Facing southwest at the intersection of S. Springer Rd. & Fremont Ave. & Foothill Exwy.



Drain on corner



Facing southeast on Fremont Ave. from S. Springer Rd.



Facing north on S. Springer Rd.



Facing south at Fremont Ave



Corner of Fremont Ave & Altos Oak Dr.

## S. Springer Rd. & Rosita Ave.



Facing east, at the intersection of. S. Springer Rd & Rosita Ave.



Facing southeast, creek access



Close-up of previous picture



Facing south, creek



Facing north, creek access



Facing north on S. Springer Rd.



Facing south on S. Springer Rd.



Facing north on S. Springer Rd.



Facing north on S. Springer Rd.



Facing east on S. Springer Rd., inlet

Facing west on S. Springer Rd., inlet

#### Santa Rita Ave. to W. Portola Ave.



Facing west on Van Buren Ave. before turning to Santa Rita Ave.



Facing northwest at the intersection of Santa Rita Ave. & W. Portola Ave.



Facing west on Los Altos Ave., drains on the south side of the intersection



Facing west onLos Altos Ave, drain from previous picture



Facing north on Lost Altos Ave.



Facing south on Los Altos Ave.

#### Shasta St.



Facing northeast at the end of Shasta St., turns into alley.



Alley after end of Shasta St large & lots of puddles



Facing southeast towards 1<sup>st</sup> St. from the end of Shasta St.



Facing northwest to alley



Facing north at the end of Shasta St. Puddles drain behind the fence



Possibly a drain under all the leaves, water naturally moves here

## Sierra Ventura Dr. and Stonehaven Dr.



Facing west on Stonehaven Dr.



Drains from previous picture



One drain is completely full of leaves.



Facing southeast on Sierra Ventura Dr.



Facing southeast on Sierra Ventura Dr.



Facing east, near Kent Dr.

## Springer Tr. to Mills Ave.



Facing south on S. Springer Rd.



Facing east on S. Springer Rd., inlet hidden by ivy



Facing north at the intersection of Springer Tr.& S. Springer Rd.



Facing northwest N. El. Monte Ave. & S. Clark Ave. intersection



Facing northwest on N. El Monte Ave.



Facing south, S. Clark Ave. from N El Monte Ave.



Facing south, drain on El Monte Ave.



Facing southeast at the corner of Mills Ave.and Otis Way



Facing east a the end of Mills Ave



Facing north on Mills Ave



Facing south on Mills Ave

### Stagi Ln., Quinhill Ave., Anita Ave., & Border Rd.



Facing southeast on the corner of Stagi Ln. & Quinhill Ave.




Facing northwest, other side of Stagi Ln.,-Anita Ave & Border Rd. intersection.




Facing southeast, Border Rd.



Facing northwest, drain blocked





Facing southeast, ditches continue down Border Rd.

#### Summerhill Ave. and S. El Monte Ave.



Facing northwest, Summerhill Ave. & S. El Monte Rd.



Corner of Summerhill Ave. & S. El Monte Rd.



Facing southwest, S. El Monte Ave. to 280



Facing northwest, directly across from Summerhill Ave.



Facing southwest on S. El Monte Rd.



Facing northeast on S. El Monte Rd

## **Sunshine Dr.**



Facing east on Sunshine Dr.



Facing west on Sunshine Dr.



Facing southeast, creek on Sunshine Dr.



Facing northeast, opposite creek

## Tyndell St.



Facing west at the Lyell St. & Tyndall St. intersection



Facing south on Tyndall St.



Facing southwest on Tyndall St,



Facing southeast on Tyndall St.



Facing south on Tyndall St.



Facing north on Tyndell St.

## Vineyard Dr. and Deodora Dr.



Facing west on Vineyard Dr.



Facing west on Vineyard Dr. (inlet pictured at left)



Facing west on Vineyard Dr., (opposite the previous picture)



Facing southwest on Deodora Dr.



Facing northeast on Vineyard Dr.



Inlet from previous picture

## Viola Pl.



Facing southeast at the end of Viola Pl.



Facing northwest, from Viola Pl. to S. El Monte Ave.



Facing southeast on Viola Pl.



Facing northeast on Viola Pl.

#### W. Edith & N. San Antonio Rd.




Facing south looking at the corner of 4<sup>th</sup> St.& W. Edith Ave.



W. Edith Ave.



Facing northeast on W. Edith Ave.



Facing south on W. Edith Ave. (opposite previous picture)



Facing east on W. Edith Ave.



Facing east, park on W. Edith Ave. and N. San Antonio Rd.



Facing southwest, intersection with Main St & W. Edith Ave



Facing north, N. San Antonio Rd.



Facing west, looking at W. Edith Ave