

#### How to stay informed about Bay Area earthquakes

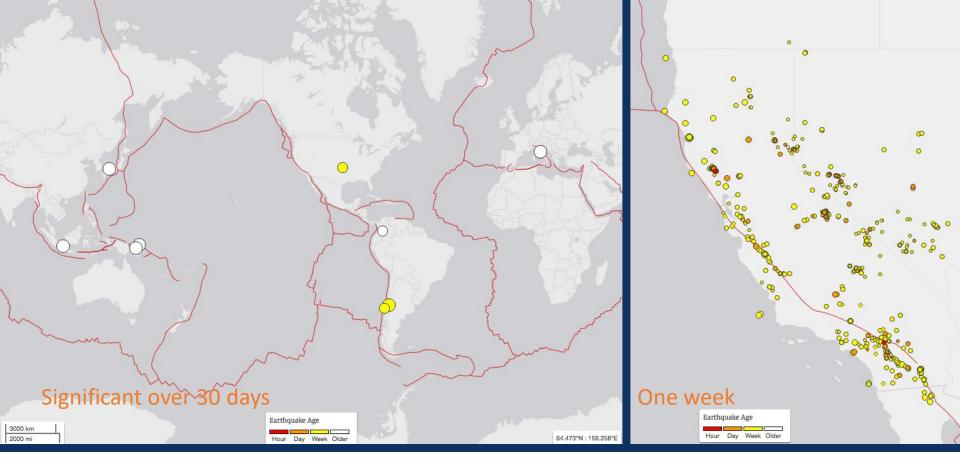
#### Jenn Strauss Product Manager



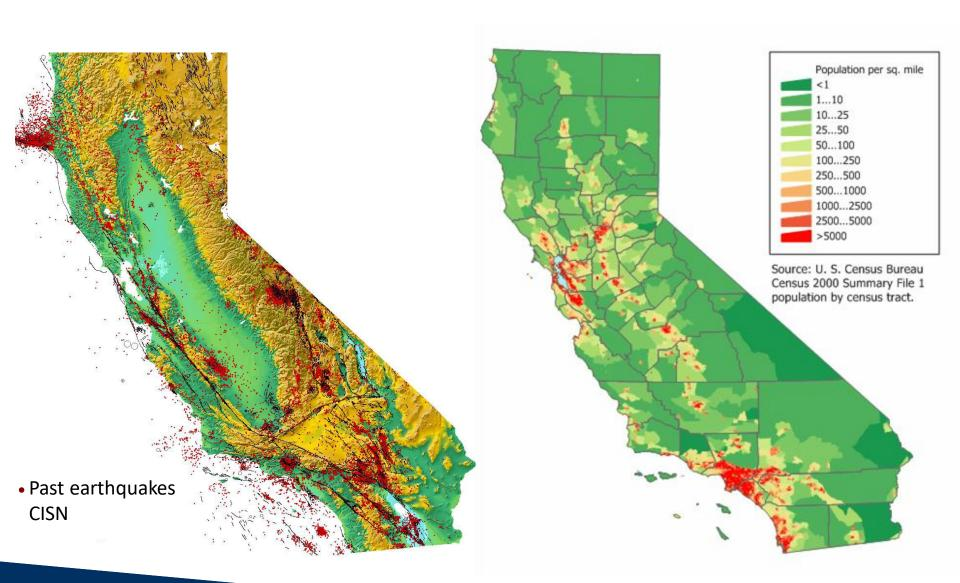


# What does it mean to 'live in earthquake country'?

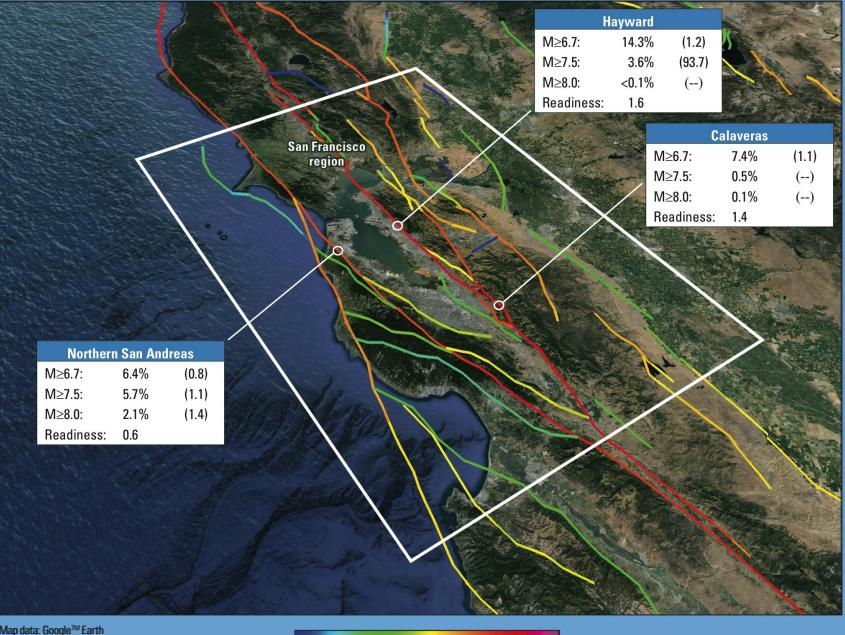












Map data: Google™ Earth Data SIO, NOAA, U.S. Navy, NGA, GEBCO Image Landsat Data LDEO-Columbia, NSF, NOAA Data MBARI

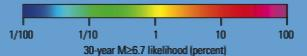
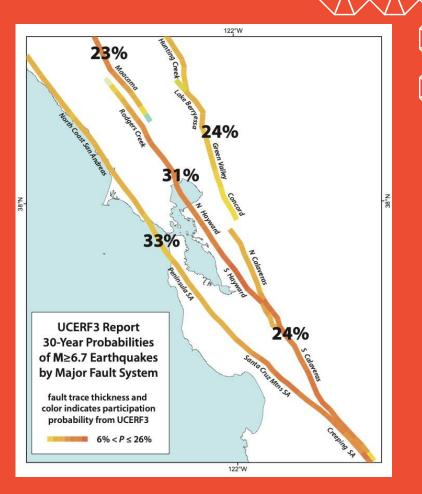


Figure 4. Likelihood of magnitude 6.7 or greater earthquakes in the next 30 years, from 2014, on the faults near San Francisco, Calif.

### **Risk summary**

- 30-year outlook
- Magnitude vs Intensity
- Building codes are good
- Learn to prepare
- Use more than one tool











ABOUT FAQ

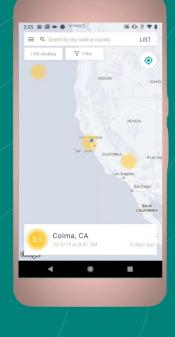
### Earthquake Early Warning now available publicly in California and Oregon

Have earthquake information at your fingertips, see damage reports shared by citizen scientists like you, help us build a global seismic network.



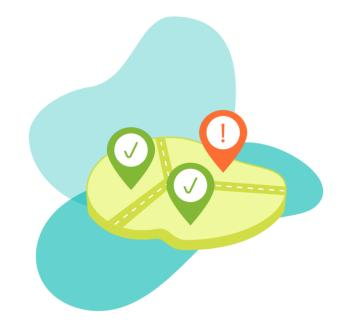






### Quickly understand the impact of an earthquake

See damage and shaking reports submitted by other community members along with information from the USGS and other global earthquake authorities.





### Stay informed

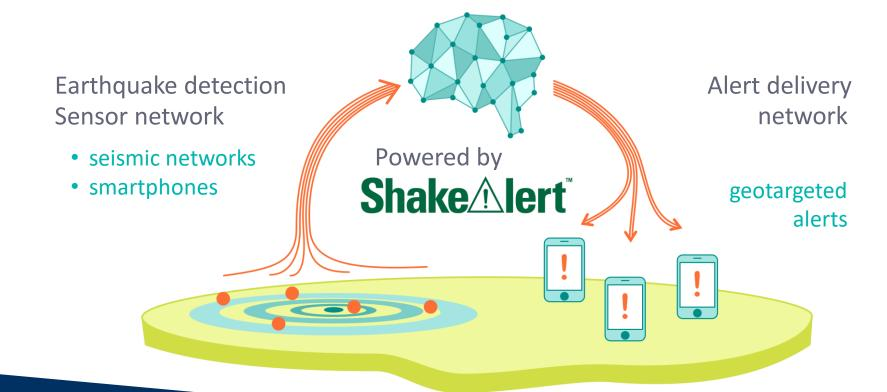
Get notifications about nearby earthquakes and track earthquakes around the globe.

### Share your experience

Felt an earthquake? Share your experience with fellow users and MyShake scientists.









### MyShake delivers ShakeAlert<sup>™</sup> across California and Oregon

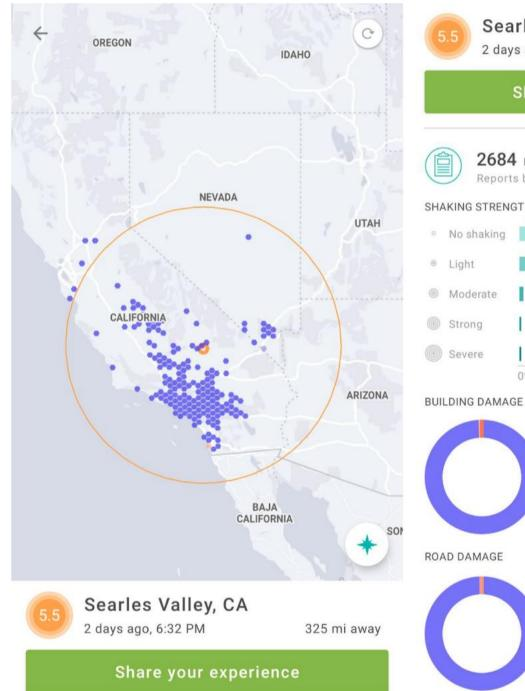
Earthquake alerts provided

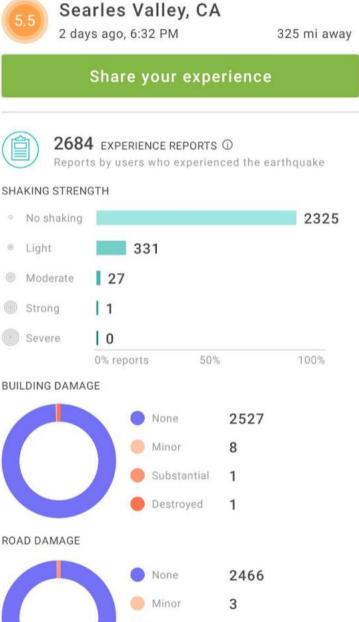
in partnership with

USGS ShakeAlert<sup>™</sup> and CalOES.

		LICT
Search by city, state o	or country	LIST
I felt shaking 🛛 🖓 Filte		<b>T</b>
CALEN I	acramento o	C
San Francisco 3 5		
San J	ose	
S	alinas	Fresn
° Monte	o rey	CALIFO
		San Luis Obispo o
		Santa Maria
Estimated - 10/7/19 at 3:11		moments ago a
٩ (		







Substantial

Destroyed

1

0

### The MyShake team



Richard Allen Pl



Jenn Strauss Product manager/PI



Sharon Pothan UX Designer



Sarina Patel PhD student




Theron Bair Sys Admin



Stephen Thompson Lead Sys Admin



Steve Allen Frontend Dev



Akie Mejia Backend Dev



#### At Home

- Protect your head and take shelter under a table
- Don't rush outside

A CONTRACTOR FOR THE

- Don't worry about turning off the gas in the kitchen





- Follow the attendant's instructions - Remain calm
- Don't rush to the exit



### Earthquake Early Warning: Dos & Don'ts

#### When Driving

- Don't slow down suddenly
- Turn on your hazard lights to alert other drivers, then slow down smoothly
- If you are still moving when you feel the earthquake, pull over safely and stop



#### Remain calm, and secure your personal safety based on your surroundings!

After seeing or hearing an Earthquake Early Warning, you have only a matter of seconds before strong tremors arrive. This means you need to act quickly to protect yourself.



Outdoors

Look out for collapsing concrete-block walls
Be careful of falling signs and broken glass
Take shelter in a sturdy building if there is one close enough

On Buses or Trains Hold on tight to a strap or a handrail



In Elevators Stop the elevator at the nearest floor and get off immediately



Near Mountains/Cliffs Watch out for rockfalls and landslides

## and landslides

### What can you do with an early warning?

Source: Seismological Research Letters

### SECURE YOUR SPACE


IDENTIFY HAZARDS AND SECURE OBJECTS





### MAKE A PLAN

WHERE TO MEET, HOW TO COMMUNICATE, WHEN TO RECONNECT WITH WORK





### ORGANIZE SUPPLIES

### 72 HOURS OF FOOD, WATER, MEDICINE, CASH





### SECURE YOUR AFFAIRS

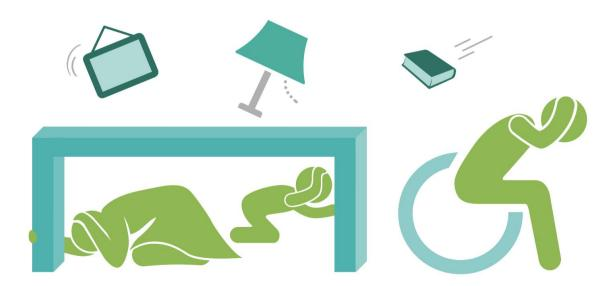
#### COPIES OF DOCUMENTS, RETROFIT, INSURE





## DROP, COVER, HOLD ON

#### WHEN THE EARTH SHAKES





# GO TO HIGH GROUND OR INLAND! The Shaking is Your Tsunami Warning



### IMPROVE SAFETY EVACUATE, HELP OTHERS





### RECONNECT RESTORE

#### TOGETHER WE CAN RECOVER





### Thank You

jastrauss@berkeley.edu www.myshake.berkeley.edu

