

City of Los Altos

Civic Center Master Plan Council Meeting

January 13, 2015







Agenda

- ☐ Context, Purpose, Intended Results
- Design Charrette Content Review
 - Review of each Team Concept
 - Learning from the Charrette
 - Budget & Costs
- ☐ Further Development of Site Options
 - Core Site Design Concept
 - Design Options
 - Options Cost Model Comparison
- □ Direction on Final Site Design





Context

☐ This is one of the final steps in the updating of the Civic Center Master Plan. This meeting will provide the 2015 Council the opportunity to review the results of the Design Charrette and input gathered from the last 11 months of public process in order to provide direction for the finalization of the Community Center site plan.





Purpose

- □ Review the outcome of the Design Charrette, including public input
- ☐ Review a summary of findings and key discoveries
- Review Community Center site design options
- □ Review cost models comparison for the Community Center site design options
- ☐ Provide opportunity for discussion of final direction for the Civic Center Master Plan





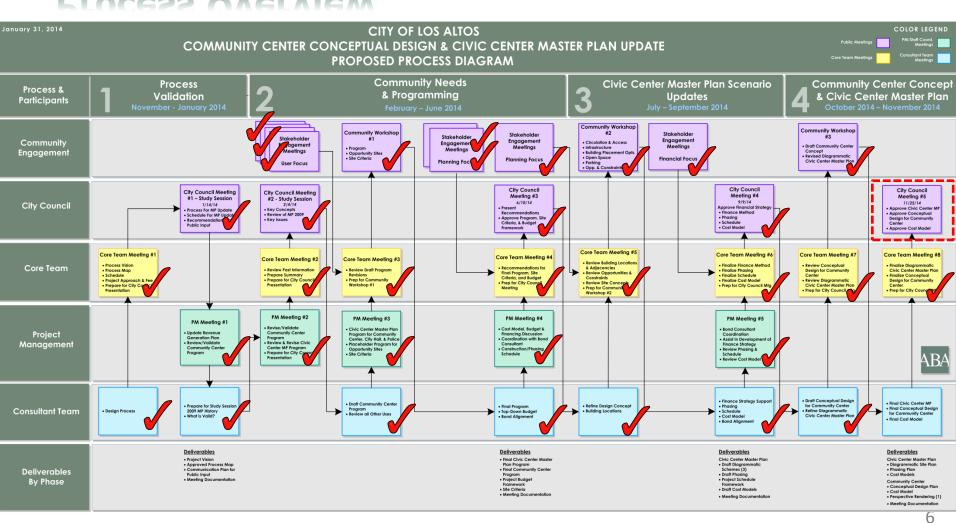
Intended Results

- ☐ Shared Understanding of the Charrette Outcome
- ☐ Shared Understanding of Public Input and Feedback
- Direction on the Final Community Center site design
- ☐ Approval to Move Forward to Finalize Cost Estimates
- □ Approval to Move Forward to Final Civic Center Master Plan and Site Rendering





Process Overview





Council Input Needed Tonight

- □ Direction on the Final Community Center Site Design
- Approval to Move Forward to Finalize Cost Estimates
- □ Approval to Move Forward to Final Civic Center Master Plan and Site Rendering





Charrette Team Concepts





Blue Team - Preserving the Spirit of Los Altos



- Maintain & ExpandOrchard
- PreserveSignificantBuildings
- Extend Edith with Subtle Ramp for Bikes & Pedestrians
- Swim Center as a Part of the Community Center





Green Team - Creating a Community Feel



- PedestrianPathways
- ☐ Underground Parking for More Greenspace
- ☐ Alley of Trees
- ☐ Community Living Room
- ☐ Community Center Cluster
- ☐ Hillview
 Parking Buffer
- ☐ Athletic Cluster
- ☐ Civic Cluster







Orange Team - Connecting Civic Center with Downtown



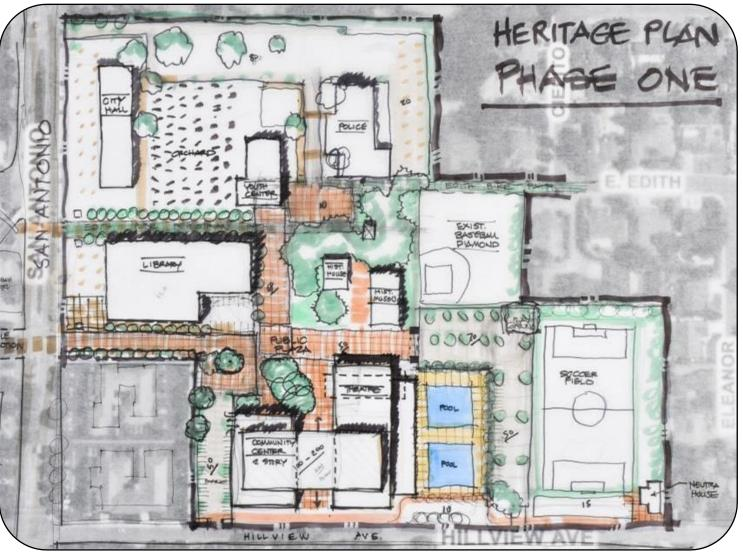
- MaintainInformality& Openness
- Meandering Pathways of Discovery
- ☐ Indoor & Outdoor Connections
- ExtendOrchard
- ☐ Flexible Fields







Purple Team - The Heritage Scheme Plan



- Creating "There" Here
- Using Simple **Innovations**
- Multifunctional Space that Links to Downtown
- Orchard Supports Cultural **Activities**
- Underground **Parking**





Learning from Charrette

Consistent Elements Across Scenarios Insights from Individual Scenarios



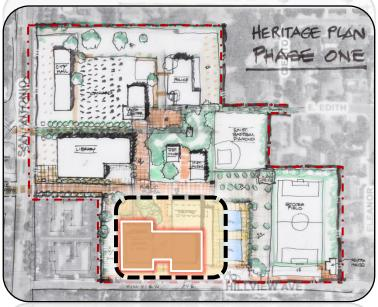


- Community Center at South West Edge
- ☐ Fields at Eastern Edge
- Aquatics Uninterrupted Adjacency to Community Center
- □ Pedestrian Linkage through site to Downtown & East Edith
- Maximization of Open Space to Relate to the Heritage Core
- □ Reduction in Vehicular and Pedestrian Traffic Crossover
- □ Acknowledgement of Hillview Residential Edge

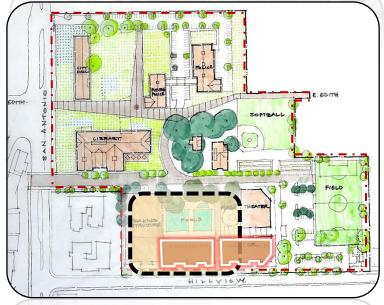


Community Center at South West Edge



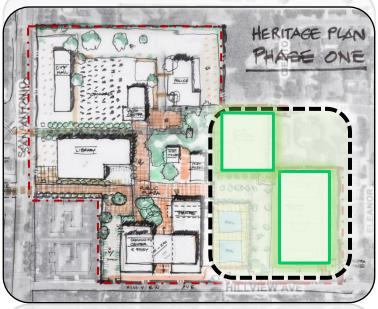


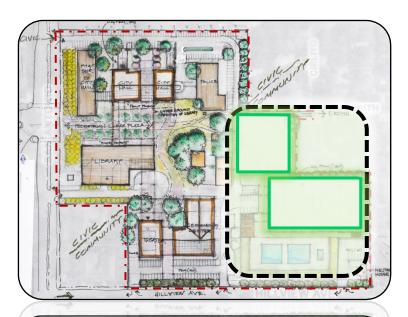




Fields at Eastern Edge

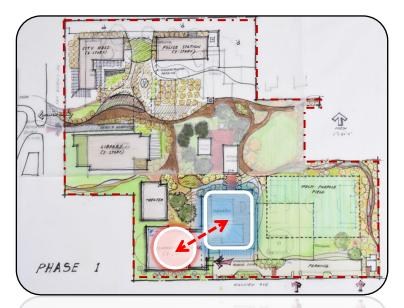


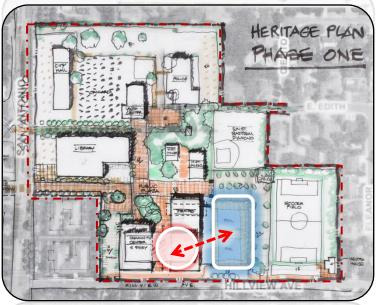


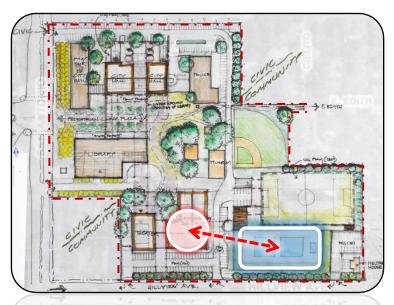


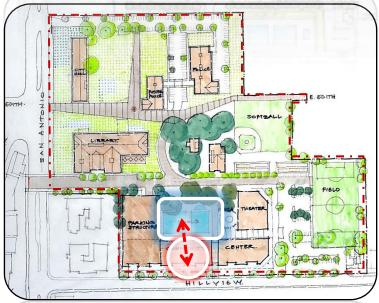


Aquatics Uninterrupted Adjacency to Community Center

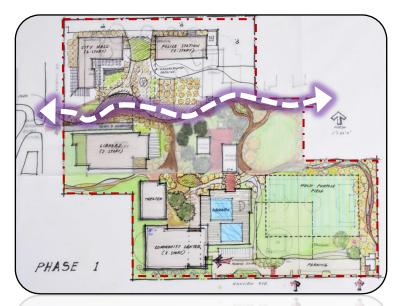


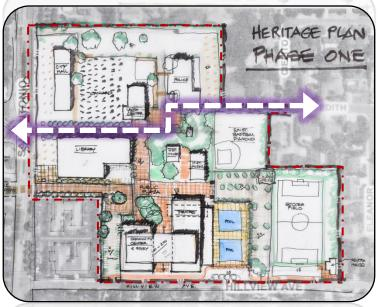




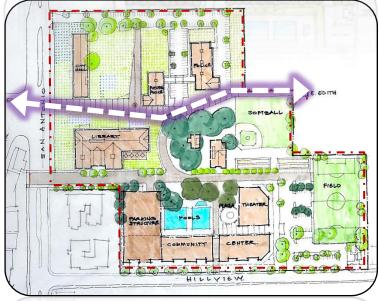


Pedestrian Linkage through Site to Downtown & East Edith

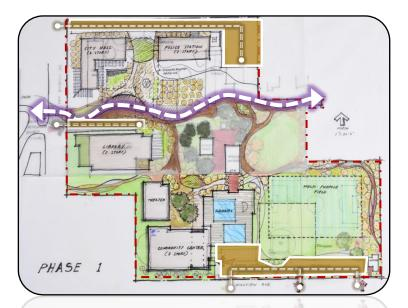


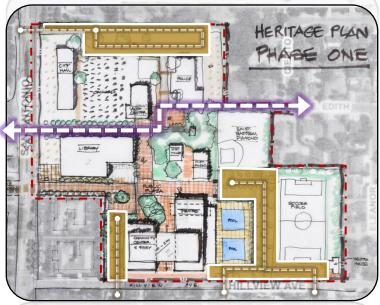


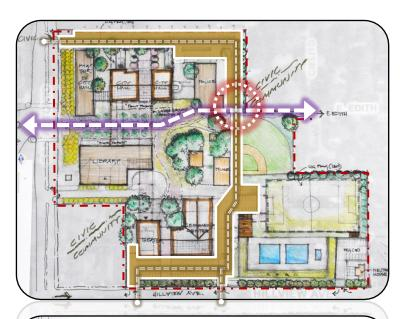


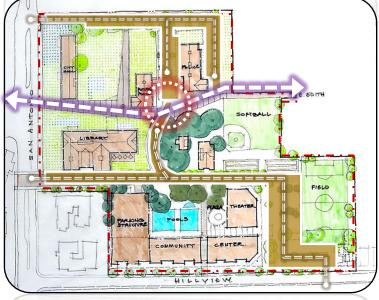


Reduction in Pedestrian and Vehicular Traffic Crossover

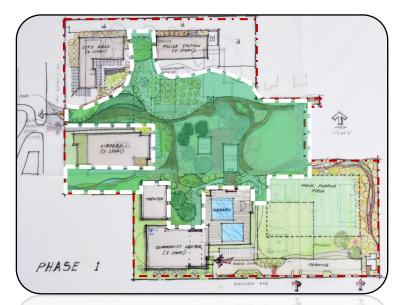








Maximization of Open Space to Relate to Heritage Core









Acknowledgement of Hillview Residential Edge



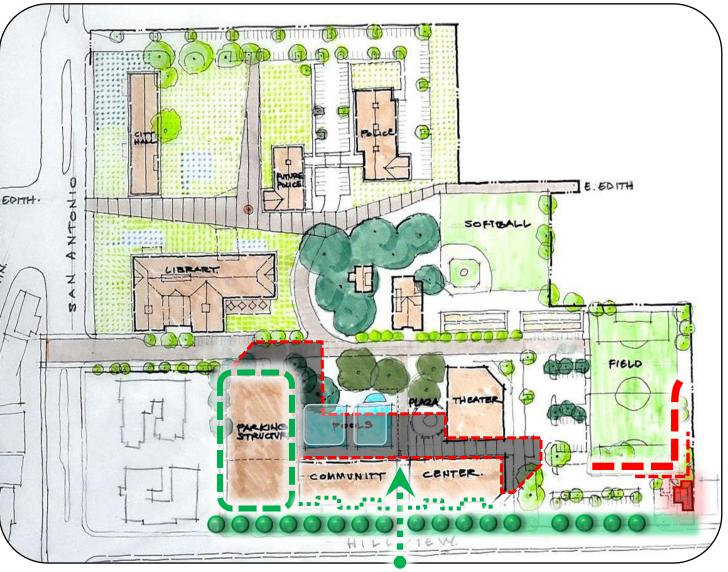








Blue Team - Preserving the Spirit of Los Altos



Opportunities:

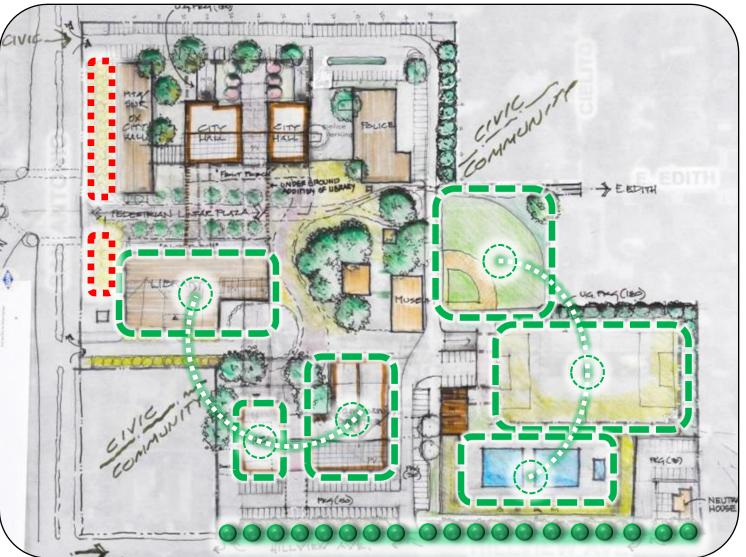
- Economical parking strategy
- ☐ Strong connection path between West and East Edith
- □ Pool noise buffered by buildings
- Building presence/entry on Hillview with landscaped edge
- Amphitheater adjacent to theater
- Development of the orchard concept
- Swim is closely tied to the community center
- Thoughtful consideration of green/sustainable strategies

- ☐ Trees encroach on the pool
- □ Pool Shaded
- ☐ Too much orchard
- Smaller field sizes
- Soccer encroaches on Neutra





Green Team - Creating a Community Feel



Opportunities:

- □ Complete site loop
- ☐ Accessibility of Neutra House enhanced
- ☐ Hillview tree buffer
- Connection of West Edith and East Edith reinforced
- Neutra aesthetic with small pavilions located throughout
- Recreational use cluster
- Community use cluster
- Utilization of space underneath fields for parking
- Community Living Room Concept developed through tightening of building adjacencies

- Vehicle egress/access at San Antonio is very challenging
- Difficult to balance on and off grade parking
- Demo of Theater in the middle of SE Quad, Not budgeted for in Phase 1
- Orchard is undefined





Orange Team - Connecting Civic Center with Downtown



Opportunities:

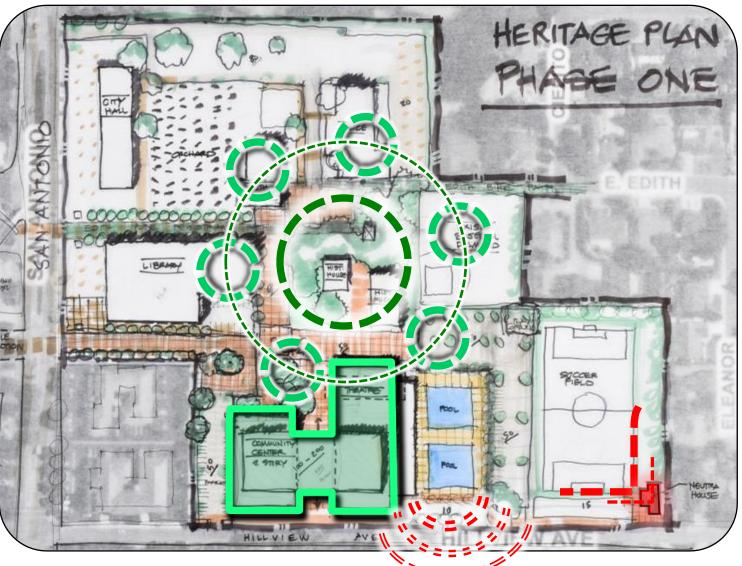
- Strong connection (pedestrian) to downtown
- ☐ Highlight sustainability/green features
- Community pathway with variety of experiences
- Respecting the past (heritage core idea)
- Looking to future: establishing a street presence/ urban edge
- Organic/Informal plan

- ☐ Field overlap is problematic
- ☐ Too much Hillview egress
- Expand Neutra House Concept
- ☐ Protect pool from Hillview





Purple Team – The Heritage Scheme



Opportunities:

- West Edith and East Edith Pedestrian connection
- ☐ Liked History mall/public plaza concept
- Love the orchard
- Structured around history house/historic core
- Multistory buildings
- Additional cross site pedestrian connections

- Pool noise for neighborhood not addressed-too close to Hillview
- Include water feature
- ☐ Too much egress at Hillview
- ☐ Orchard too big/reduce size
- Neutra squeezed by Soccer Field





Budget & Costs

Project Budget – Phase 1 Cost by Component Cost Model Comparison





Project Budget - Phase 1

		Low	High
Project Budget		\$ 60.00 M	\$ 70.00 M
Escalation 3.5 years	14.70%	\$ 7.69 M	\$ 8.97 M
Today		\$ 52.31 M	\$ 61.03 M
Project Contingency	10%	\$ 4.76 M	\$ 5.55 M
Subtotal		\$ 47.55 M	\$ 55.48 M
Soft Costs	35%	\$ 12.33 M	\$ 14.38 M
Construction Cost Total Budget		\$ 35 M	\$ 41 M





Cost by Component - Phase 1

Component	Size	Construction Cost
Community Center	55,600 SF	\$ 25.33 M
Swim Center	39,860 SF	\$ 5.15 M
Soccer	1 field	\$ 1.01 M
Baseball Field	1 field	\$ 0.50 M
Parking		
Surface	20 stalls	\$ 0.13 M
Surface	100 stalls	\$ 0.64 M
Structured	100 stalls	\$ 3.19 M
Underground	100 stalls	\$ 6.38 M





Cost by Component - Phase 1

OST DV L OMBOORE		RUSCE
Component	Size	Construction Cost
Demolition		
Community Center		\$ 0.41 M
Bus Barn Theater		\$ 0.06 M
LAYC		\$ 0.06 M
Site		
Site Preparation Full Extent of Project Area		\$ 4 / SF
Development Landscape or hardscape		\$ 15 / SF
Specialty, allowance		\$ 0.61 M
Orchard, tilled earth		\$ 0.08 M
Orchard, decomposed granite		\$ 0.13 M





Infrastructure Cost by Location

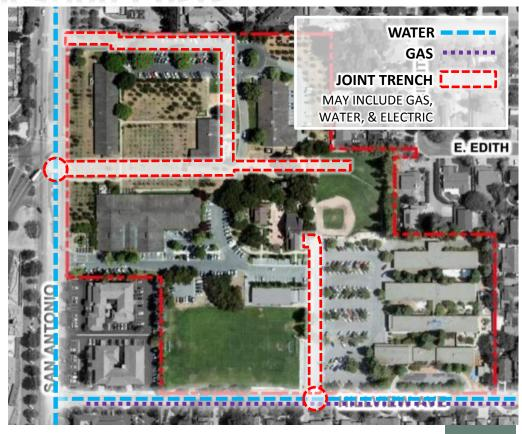
	Lt I UZI	
Component	Construction Cost	
Community Center		
Location 1	\$ 0.36 M	
Location 2	\$ 0.29 M	
Location 3	\$ 0.29 M	
Location 4	\$ 0.27 M	
Soccer		
Location 2	-	
Location 4	\$ 0.12 M	
Swim		
Location 2	\$ 0.27 M	
Location 3	\$ 0.26 M	
Location 4	\$ 0.22 M	





Infrastructure Relocation Costs


Component	Construction Cost	
Relocate Utility Service		
Cal Water and PG&E	¢ 0 24 N4	
from San Antonio Rd	\$ 0.24 M	
PG&E	\$ 0.18 M	
from Hillview	\$ 0.10 W	





Cost Model Comparison

☐ Budget \$35-41 M (in today's dollars)





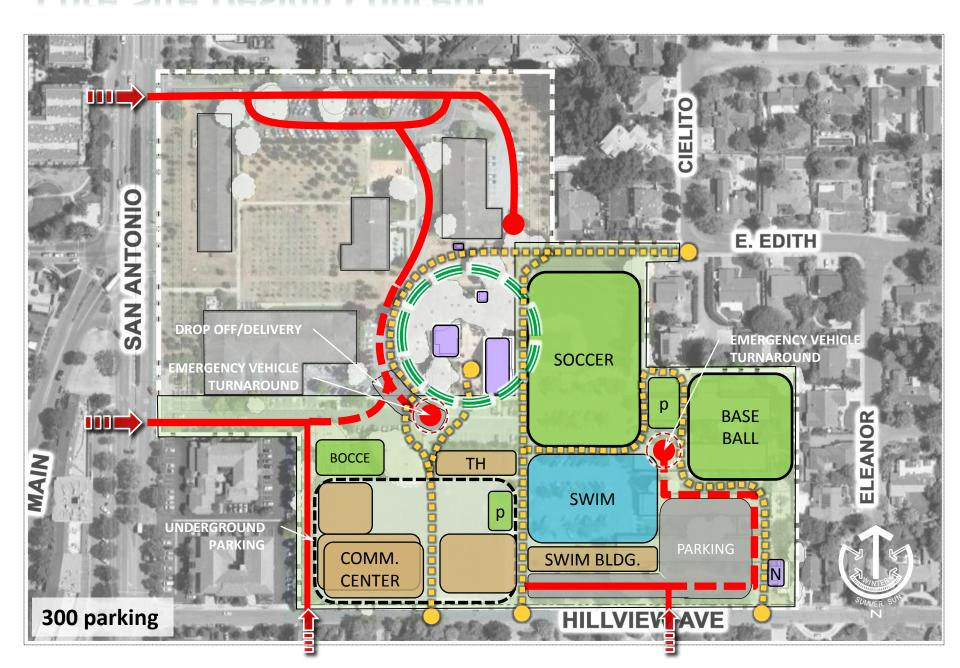


Site Options

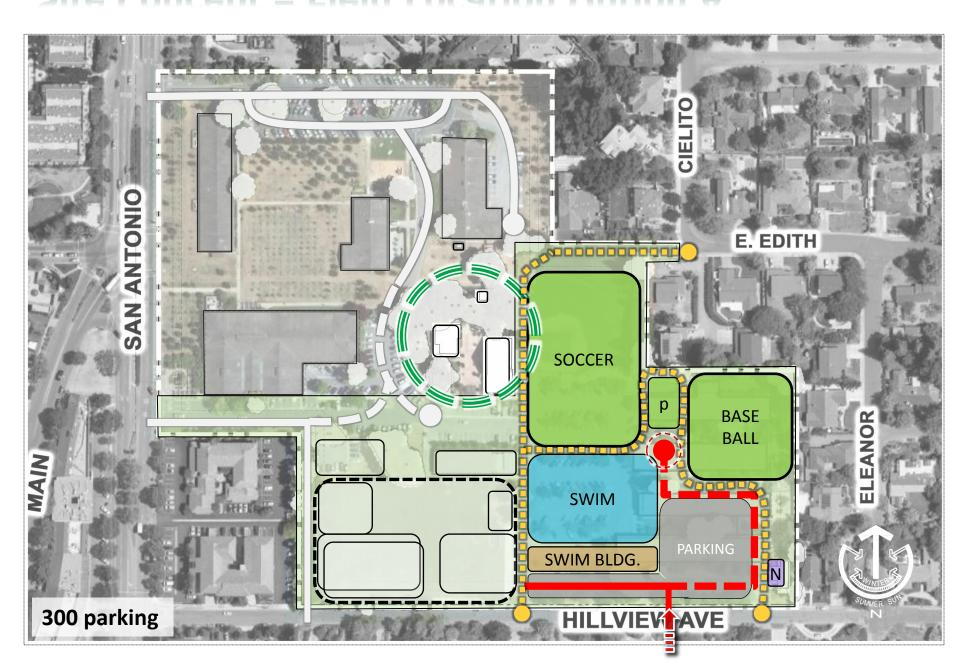
Core Site Design Concept
Field Location Options
Community Center Location Options
Cost Model Comparison



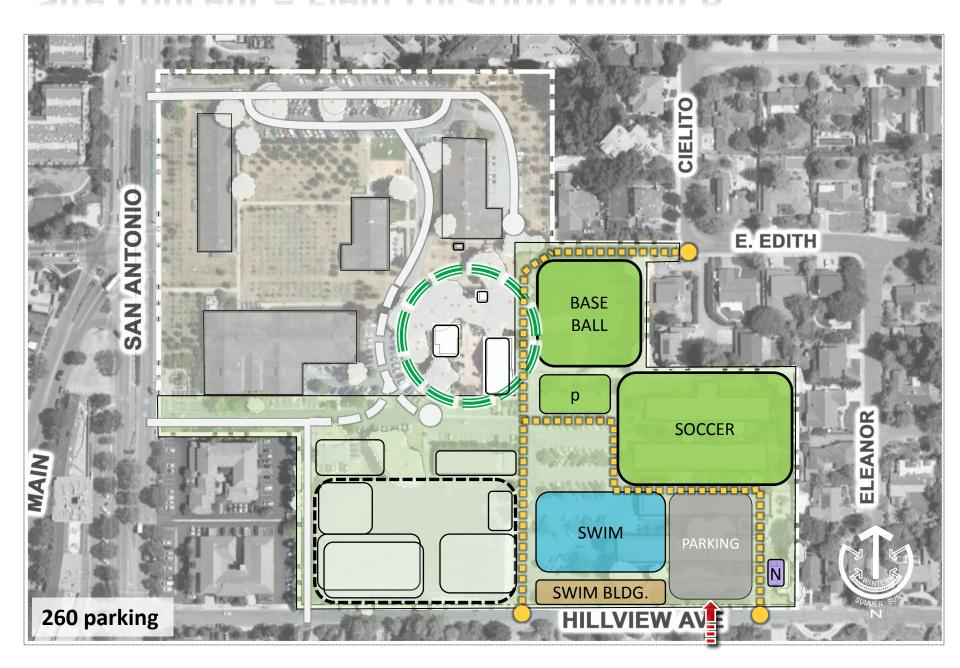
Core Site Pesign Concept



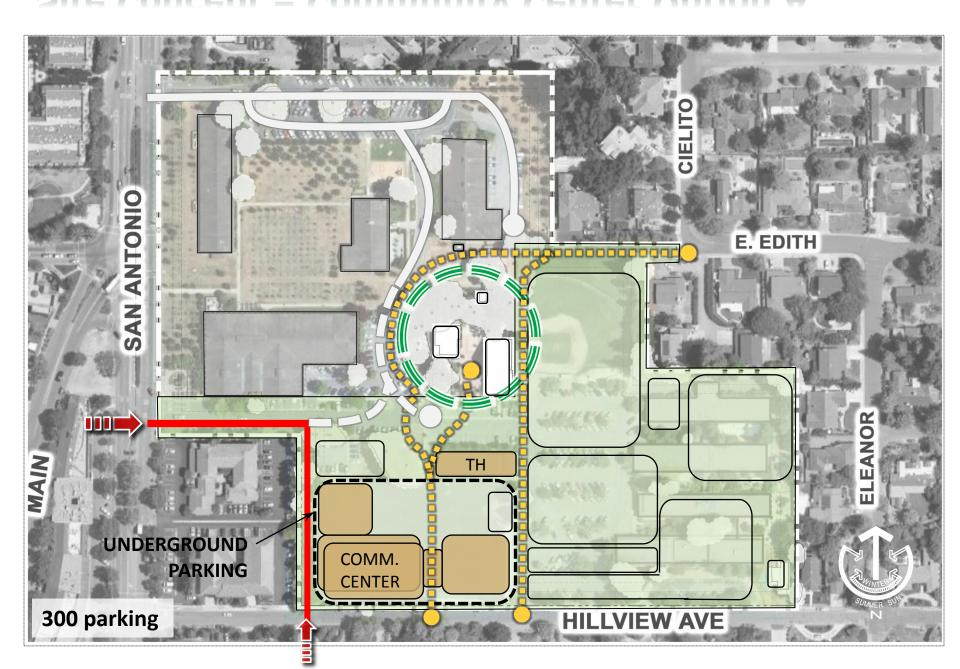
Site Concept - Field Location Option A



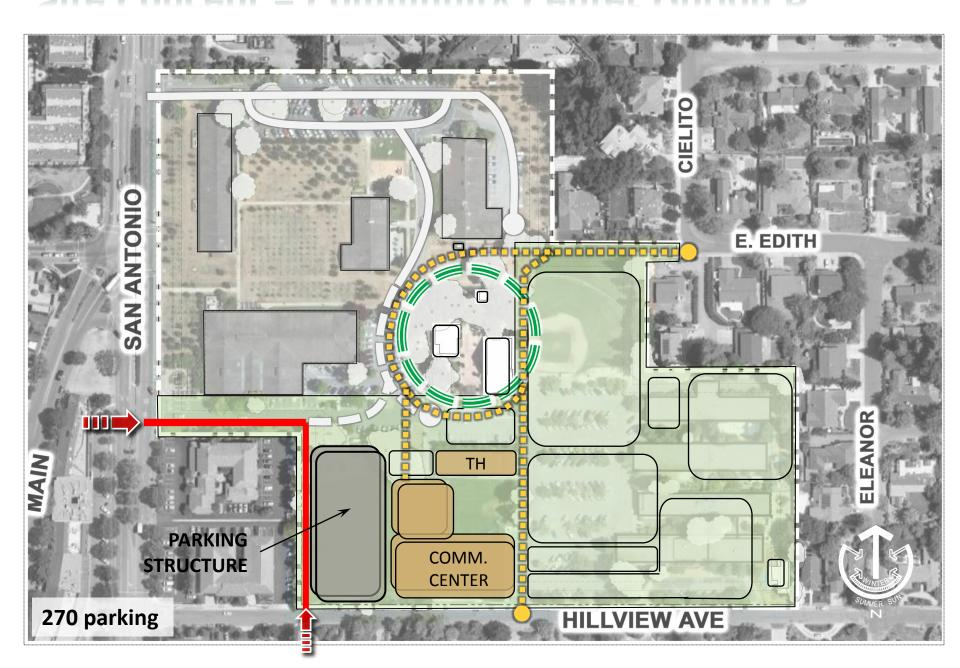
Site Concept - Field Location Option B



Site Concept - Community Center Option A



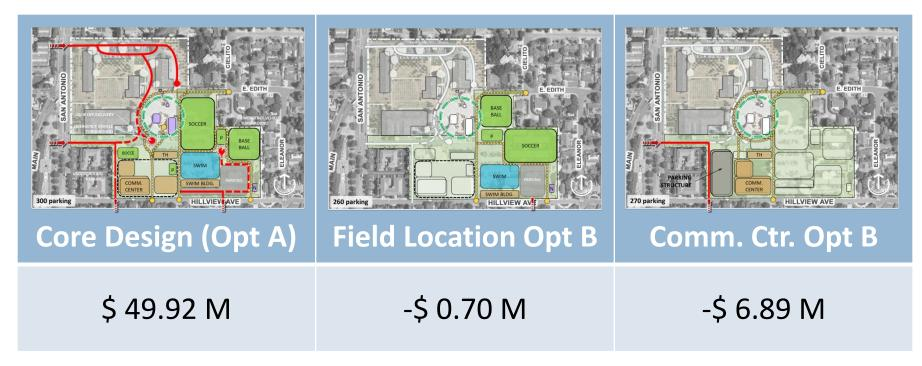
Site Concept - Community Center Option B





Cost Model Comparison

■ Budget \$35-41 M (in today's dollars)







Cost Model Comparison

☐ Budget \$35-41 M (in today's dollars)



+ 100 underground pkg. (A or B)

+\$ 6.38 M



+ 100 structured pkg. (B)

+\$ 3.19 M





Council Input Needed Tonight

- Direction on the Final Community Center Site Design
- Approval to Move Forward to Finalize Cost Estimates
- □ Approval to Move Forward to Final Civic Center Master Plan
 & Site Rendering





Conclusion

- Next Steps
- ☐ Feedback

