

DATE: March 4, 2015

AGENDA ITEM # 4

**TO:** Design Review Commission

**FROM:** David Kornfield, Planning Services Manager

SUBJECT: 14-SC-43 – 582 Glen Alto Drive

This project was continued from the February 18, 2015 meeting due to a lack of quorum.

The attached February 18, 2015 report to Design Review Commission stands as written: staff has not received any additional correspondence.

The project was re-noticed to the immediately surrounding 11 property owners and re-posted for this meeting.



DATE: February 18, 2015

AGENDA ITEM # 3

TO: Design Review Commission

FROM: David Kornfield, Planning Services Manager

SUBJECT: 14-SC-43 – 582 Glen Alto Drive

#### **RECOMMENDATION:**

Approve design review application 14-SC-43 subject to the findings and conditions

#### PROJECT DESCRIPTION

This is a design review application for a two-story house, which was continued from a prior meeting. The project includes 2,254 square feet on the first story and 1,424 square feet on the second story. The following table summarizes the project's technical details:

GENERAL PLAN DESIGNATION:	Single-Family, Residential					
ZONING:	R1-10					
PARCEL SIZE:	10,512 square feet					
MATERIALS:	Composition shingle roof, cement plaster siding,					
	wood trim and ledge stone wainscot					

	Existing	Proposed	Allowed/Required
<b>COVERAGE:</b>	1,737 square feet	3,153 square feet	3,153 square feet
FLOOR AREA:			
First Story	1,737 square feet	2,254 square feet	
Second Story	N-A	1,424 square feet	
Total	1,737 square feet	3,678 square feet	3,679 square feet
SETBACKS:			
Front	25 feet	28 feet	25 feet
Rear	70 feet	62 feet	25 feet
Right side $(1^{st}/2^{nd})$	8 feet/N-A	8 feet/17 feet	7 feet/14.5 feet
Left side $(1^{st}/2^{nd})$	9 feet/N-A	7 feet/18 feet	7 feet/14.5 feet
HEIGHT:	14 feet	25 feet	27 feet

#### BACKGROUND

This project was continued from the January 14, 2015 meeting. At that meeting the Commission received concerns from four residents with regard to the covered porch at the rear, the second story windows facing the sides and the compatibility of the design with the neighborhood character. The Commission continued their review and provided direction to:

- Reduce the bulk and mass with regard to neighborhood character; and
- Work with the neighbors to address concerns.

The meeting minutes, staff report and building elevations from the prior meeting are attached for reference.

#### DISCUSSION

The applicant made four substantial changes to the project in response to the Commission's direction:

- 1. The front yard setback was increased by three feet, to 28 feet, to align with the structure with the west;
- 2. The rear porch was reconfigured from a 20-foot deep, gable roof projection to an eight-foot deep hip roof;
- 3. The rear-facing balcony was omitted; and
- 4. The roof pitch was lowered, which resulted in an overall height reduction of two feet, for an overall height of 25 feet.

Although the floor area and lot coverage of the project remains the same, staff believes that the changes substantially address the Commission's direction. The front yard setback alignment helps the project fit in better to the pattern of the structures. The shallower rear porch and balcony removal helps minimize bulk and privacy impacts to the adjacent properties. And the roof pitch change helps minimize the profile, mass and height of the structure.

Staff received an email from the property owner at 568 Glen Alto Drive, who resides to the right of the project. The letter appreciates the changes to the plans but raises a concern about increasing the front yard setback as that works against their concern about minimizing the projection of the rear of the house. The letter also raises a concern about the location of the air conditioning unit near the rear. While the setback and porch are related to discretionary design issues, the air conditioning is subject to the City's ministerial noise regulations and beyond the purview of the Commission.

As a refinement to the original recommendation, staff included a condition to protect the proposed landscape screening.

#### ENVIRONMENTAL REVIEW

Environmental review is not required. This project is categorically exempt from environmental review under Section 15301 of the Environmental Quality Act since is a single-family dwelling in a single-family residential zoning district.

Cc: Matt Kansky, 582 Glen Alto LLC, Property Owner Daryl Fazekas, Architect

Attachments:

- A. Design Review Commission Minutes dated January 14, 2015
- B. Staff Report to the Design Review Commission dated January 14, 2015
- C. Original Site Plan and Building Elevations

D. Correspondence

#### **FINDINGS**

#### 14-SC-43—582 Glen Alto Drive

With regard to design review for a two-story structure, the Design Review Commission finds the following in accordance with Section 14.76.050 and Section 14.06.120 of the Municipal Code:

- a. The proposed structure complies with all provisions of this chapter;
- b. The height, elevations, and placement on the site of the propose structure, when considered with reference to the nature and location of residential structures on adjacent lots, will avoid unreasonable interference with views and privacy and will consider the topographic and geologic constraints imposed by particular building site conditions;
- c. The natural landscape will be preserved insofar as practicable by minimizing tree and soil removal; grade changes shall be minimized and will be in keeping with the general appearance of neighboring developed areas;
- d. The orientation of the proposed structure in relation to the immediate neighborhood will minimize the perception of excessive bulk and mass;
- e. General architectural considerations, including the character, size, scale, and quality of the design, the architectural relationship with the site and other buildings, building materials, and similar elements have been incorporated in order to insure the compatibility of the development with its design concept and the character of adjacent buildings; and
- f. The proposed structure has been designed to follow the natural contours of the site with minimal grading, minimum impervious cover, and maximum erosion protection.

#### CONDITIONS

#### 14-SC-43-582 Glen Alto Drive

- 1. The approval is based on the plans received on January 30, 2015 and the written application materials provide by the applicant, except as be modified by these conditions.
- 2. The applicant shall obtain an encroachment permit from the Engineering Division prior to doing any work within the public street right-of-way. The applicant shall work with the Engineering Division to provide street shoulder landscape in accordance with the City's Shoulder Paving Policy.
- 3. The privacy screening along the side and rear property lines as shown on the site plan is protected and shall not be removed without a tree removal permit from the Community Development Director.
- 4. The applicant/owner agrees to indemnify, defend, protect, and hold City harmless from all costs and expenses, including attorney's fees, incurred by the City or held to be the liability of City in connection with City's defense of its actions in any proceeding brought in any State or Federal Court, challenging any of the City's action with respect to the applicant's project.

#### 5. Prior to building permit submittal, the plans shall include:

- a. The conditions of approval shall be incorporated into the title page of the plans;
- b. Fire sprinklers to be installed pursuant to Section 12.10 of the Municipal Code;
- c. The location of underground utilities pursuant to Section 12.68 of the Municipal Code. Underground utility trenches should avoid the drip-lines of all protected trees;
- d. Verification that all new additions and altered square footage will comply with the California Green Building Standards pursuant to Section 12.26 of the Municipal Code and provide a signature from a Qualified Green Building Professional;
- e. The measures to comply with the New Development and Construction and Construction Best Management Practices and Urban Runoff Pollution Prevention program, as adopted by the City for the purposes of preventing storm water pollution (i.e. downspouts directed to landscaped areas, minimize directly connected impervious areas, etc);
- f. The location of any air conditioning units on the site plan and the manufacturer's sound rating for each unit; and
- g. A landscape plan prepared by a licensed landscape professional showing how the plans comply with the City's Water Efficient Landscape Regulations (LAMC Chapter 12.36).

#### 6. Prior to final inspection:

a. All front yard landscaping and privacy screening shall be maintained and/or installed as required by the Planning Division;

- b. Submit verification that the structure was built in compliance with the City's Green Building Ordinance (Section 12.26 of the Municipal Code); and
- c. Provide a landscape installation assessment by a certified landscape professional certifying that the landscaping and irrigation system were installed per the approved landscape plan and are compliant with LAMC Chapter 12.36.



#### 5. <u>14-SC-43 – M. Kansky – 582 Glen Alto Drive</u>

Design review for a two-story house. The project includes 2,254 square feet on the first story and 1,425 square feet on the second story. *Project Planner: Kornfield* 

Senior Planner DAHL presented the staff report recommending approval of design review application 14-SC-43 subject to the findings and conditions.

Project applicant Matt Kansky presented the project and noted that the goal was to work with the neighborhood, that he reduced the eave height from 11 feet to nine and a half, can alter the design to address neighbor privacy concerns, and wants neighbors to be happy.

Four neighbors spoke in opposition and gave the following comments: concerned about the covered patio in the rear yard that has large visual impacts; a flat roof or other design should be used for the covered porch; the roof should be removed or replaced with lower massing or moved to a different location on the lot; concerned about the two-story windows on the side elevation; reduce the number of windows and plant more trees; every other house has a 10-foot side yard setback; and the design is not compatible with the neighborhood. There was no other public comment.

The commissioners discussed the project and provided the following comments: concern about the house maxing the building envelope; concern about the balcony and privacy impacts on a narrow lot; design is too bulky and massive and doesn't fit in the neighborhood; should change height and massing to not tower over the adjacent homes; plans need more detail and work; and the project needs to be continued to address neighbor concerns.

MOTION by Commissioner WHEELER, seconded by Commissioner MEADOWS, to continue design review application 14-SC-43, with the following direction:

- Reduce the bulk and mass for better integration with the neighborhood.
- Work to address the neighbors concerns.

THE MOTION CARRIED UNANIMOUSLY (3/0).

#### COMMISSIONERS' REPORTS AND COMMENTS

None.

#### POTENTIAL FUTURE AGENDA ITEMS

None.

#### **ADJOURNMENT**

Vice-Chair KIRIK adjourned the meeting at 8:32 PM.

Zachary Dahl, AICP Senior Planner

.



DATE: January 14, 2015

AGENDA ITEM #4

# ATTACHMENT B

TO: Design Review Commission

FROM: David Kornfield, Planning Services Manager

SUBJECT: 14-SC-43 – 582 Glen Alto Drive

#### **RECOMMENDATION:**

Approve design review application 14-SC-43 subject to the findings and conditions

## **PROJECT DESCRIPTION**

This project will demolish the existing house and construct a new two-story house. The new twostory house includes 2,254 square feet on the first story and 1,424 square feet on the second story. The following table summarizes the project's technical details:

GENERAL PLAN DESIGNATION: ZONING: PARCEL SIZE: MATERIALS: Single-Family, Residential R1-10 10,512 square feet Composition shingle roof, cement plaster siding, wood trim and ledge stone wainscot

	Existing	Proposed	Allowed/Required
COVERAGE:	1,737 square feet	3,153 square feet	3,153 square feet
FLOOR AREA:			
First Story	1,737 square feet	2,254 square feet	
Second Story	N-A	1,424 square feet	
Total	1,737 square feet	3,678 square feet	3,679 square feet
SETBACKS:		*	
Front	25 feet	25 feet	25 feet
Rear	70 feet	52 feet	25 feet
Right side $(1^{st}/2^{nd})$	8 feet/N-A	8 feet/17 feet	7 feet/14.5 feet
Left side $(1^{st}/2^{nd})$	9 feet/N-A	7 feet/18 feet	7 feet/14.5 feet
HEIGHT:	14 feet	27 feet	27 feet

#### BACKGROUND

#### Neighborhood Context

The subject property is located in a Consistent Character Neighborhood, as defined in the City's Residential Design Guidelines. The immediate vicinity has low-profile, mostly single-story houses with simple forms and rustic materials. The structures have a mixture of hip and gable style roofs. One modestly massed, two-story house is located across the street. The houses have fairly uniform front yard setbacks, although a few of the nearby structures on the south side of the street are set back farther. The street generally appears open with the structures visible and no distinct street tree pattern.

#### DISCUSSION

#### **Design Review**

In Consistent Character Neighborhoods, the City's Single-Family Residential Design Guidelines suggest that good designs have design elements, materials, and scale found within the neighborhood. Projects should "fit in" and lessen abrupt changes. The sizes of homes should not be significantly larger than other homes found in the neighborhood.

The proposed design fits in well with the neighborhood. It has some design elements such as the prominent two-car garage and simple, low pitched hip roof forms that are in common in the surrounding neighborhood character. The projecting entry is found on a nearby structure as with the recessed porch element. The building materials such as composition roofing, cement plaster siding, wood trim and brackets, and ledge stone wainscoting are rustic and appropriate to the design and the neighborhood context.

The proposed front yard setback is appropriately set at 25 feet from the property line. Although the structure to the east is set back farther, the project's setback helps reinforce the prevailing front yard setback. The proposed seven- and eight-foot side yard setbacks for the first story are slightly less than the prevailing 10-foot side yard setbacks; however, there is some variation in the lot width and width of the structures along the street, which minimizes this difference.

The structure's massing is fairly simple and fits in well. The building is not heavily articulated reflecting the understated appearance of the surrounding structures; only two small gable roof elements punctuate the roof forms that slope away from the street. The nine-foot wall plates combined with the 18-inch eave overhangs results in a visible exterior side wall height of approximately nine feet, six inches. This wall height, which is relatively low for a new house, will maintain a compatible scale with the surrounding neighborhood.

#### Privacy and Landscape

The project does a good job of minimizing the privacy impacts to the sides. The first floor is set low to the grade, which helps maintain privacy at the lower level. The second story windows facing the sides are small and set relatively high up on the wall with approximately five-foot tall sill heights.

Design Review Commission 14-SC-43 – 582 Glen Alto Drive January 14, 2015 Although the left side of the second story has five windows, three of them are in a clearstory element and the others are in a closet or bathroom.

The second story Master Bedroom/Bath and Bedroom No. 2 face the rear yard. While the rear elevation is 72 feet from the rear property line, it has the potential to affect privacy without landscape mitigation. The six-foot deep balcony is partially recessed behind Bedroom No. 2 and obscured by the gable roof over the outdoor living porch; therefore, views to the west are somewhat limited. To screen views toward the rear, the project will be planting a row of Podocarpus and Tristania trees along the side and rear property lines. With these new screening trees, the project will be maintaining a reasonable level of privacy.

The project removes several minor trees in the rear yard including a persimmon, a fig, a mock orange (philaderphus) and an apple, which seem appropriate. To replace these trees, two new Category II Street Trees will be planted along the front property line. The conceptual landscape plan also shows new paves and landscaping in the front yard. With these new trees and landscaping, the project complies with the City's landscaping and street tree guidelines.

Also, since this project includes developer installed landscaping in excess of 2,500 square feet, the project will be subject to the City's Water Efficient Landscape Regulations.

#### ENVIRONMENTAL REVIEW

Environmental review is not required. This project is categorically exempt from environmental review under Section 15301 of the Environmental Quality Act since is a single-family dwelling in a single-family residential zoning district.

Cc: Matt Kansky, 582 Glen Alto LLC, Property Owner Daryl Fazekas, Architect

#### Attachments:

- A. Application
- B. Neighborhood Compatibility Worksheet
- C. Area and Vicinity Maps

#### FINDINGS

#### 14-SC-43-582 Glen Alto Drive

With regard to design review for a two-story structure, the Design Review Commission finds the following in accordance with Section 14.76.050 and Section 14.06.120 of the Municipal Code:

- a. The proposed structure complies with all provisions of this chapter;
- b. The height, elevations, and placement on the site of the propose structure, when considered with reference to the nature and location of residential structures on adjacent lots, will avoid unreasonable interference with views and privacy and will consider the topographic and geologic constraints imposed by particular building site conditions;
- c. The natural landscape will be preserved insofar as practicable by minimizing tree and soil removal; grade changes shall be minimized and will be in keeping with the general appearance of neighboring developed areas;
- d. The orientation of the proposed structure in relation to the immediate neighborhood will minimize the perception of excessive bulk and mass;
- e. General architectural considerations, including the character, size, scale, and quality of the design, the architectural relationship with the site and other buildings, building materials, and similar elements have been incorporated in order to insure the compatibility of the development with its design concept and the character of adjacent buildings; and
- f. The proposed structure has been designed to follow the natural contours of the site with minimal grading, minimum impervious cover, and maximum erosion protection.

#### **CONDITIONS**

#### 14-SC-43—582 Glen Alto Drive

- 1. The approval is based on the plans received on January 7, 2015 and the written application materials provide by the applicant, except as be modified by these conditions.
- 2. The applicant shall obtain an encroachment permit from the Engineering Division prior to doing any work within the public street right-of-way. The applicant shall work with the Engineering Division to provide street shoulder landscape in accordance with the City's Shoulder Paving Policy.
- 3. The applicant/owner agrees to indemnify, defend, protect, and hold City harmless from all costs and expenses, including attorney's fees, incurred by the City or held to be the liability of City in connection with City's defense of its actions in any proceeding brought in any State or Federal Court, challenging any of the City's action with respect to the applicant's project.

#### 4. Prior to building permit submittal, the plans shall include:

- a. The conditions of approval shall be incorporated into the title page of the plans;
- b. Fire sprinklers to be installed pursuant to Section 12.10 of the Municipal Code;
- c. The location of underground utilities pursuant to Section 12.68 of the Municipal Code. Underground utility trenches should avoid the drip-lines of all protected trees;
- d. Verification that all new additions and altered square footage will comply with the California Green Building Standards pursuant to Section 12.26 of the Municipal Code and provide a signature from a Qualified Green Building Professional;
- e. The measures to comply with the New Development and Construction and Construction Best Management Practices and Urban Runoff Pollution Prevention program, as adopted by the City for the purposes of preventing storm water pollution (i.e. downspouts directed to landscaped areas, minimize directly connected impervious areas, etc);
- f. The location of any air conditioning units on the site plan and the manufacturer's sound rating for each unit; and
- g. A landscape plan prepared by a licensed landscape professional showing how the plans comply with the City's Water Efficient Landscape Regulations (LAMC Chapter 12.36).

#### 5. Prior to final inspection:

- a. All front yard landscaping and privacy screening shall be maintained and/or installed as required by the Planning Division;
- b. Submit verification that the addition was built in compliance with the City's Green Building Ordinance (Section 12.26 of the Municipal Code); and
- c. Provide a landscape installation assessment by a certified landscape professional certifying that the landscaping and irrigation system were installed per the approved landscape plan and are compliant with LAMC Chapter 12.36.

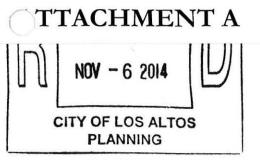
Design Review Commission 14-SC-43 – 582 Glen Alto Drive January 14, 2015





**CITY OF LOS ALTOS** 

**GENERAL APPLICATION** 



Type of Review Requested: (Check all boxes that apply)


Permit # 1106409

One-Story Design Review	Sign Review	Multiple-Family Review				
Two-Story Design Review	Sidewalk Display Permit	Rezoning				
Variance(s)	Use Permit	R1-S Overlay				
Lot Line Adjustment	Tenant Improvement	<b>General Plan/Code Amendment</b>				
Tentative Map/Division of Land	ve Map/Division of Land Preliminary Project Review Appeal					
Subdivision Map Review	Commercial Design Review	Other:				
	82 6les Alto					
Project Proposal/Use: S_ F						
Current Use of Property: S F	R					
1		はないたう				
Assessor Parcel Number(s) 10	<u>9 - 59-006</u> Site A	rea: 10152				
New Sq. Ft.: 3259 Remov	deled Sq. Ft.: O Existi	ng Sq. Ft. to Remain: 🔿				
	22					
Total Existing Sq. Ft.: 1231	Total Proposed Sq. Ft. (inclue	ling basement): <u>3257</u>				
Applicant's Name: <u> </u>	KANSKY 269-3181 Business Telep	hone #:				
	x 3820					
		10711				
City/State/Zip Code:	Altos CA 94	02 9				
Property Owner's Name: 58:	2 6len Alto, 2LC					
	0 7:01					
(50-71	S9-3181 Business Teleph	one #:				
Home Telephone #:650-26	0 7:01	one #:				
Home Telephone #: <u>650-26</u> Mailing Address: <u>Po R</u>	SQ-3181 Business Teleph	•.				

\* \* \* If your project includes complete or partial demolition of an existing residence or commercial building, a demolition permit must be issued and finaled prior to obtaining your building permit. Please contact the Building Division for a demolition package. \* \* \*

(continued on back)

14-SC-43



In order for your design review application for single-family residential remodel/addition or new construction to be successful, it is important that you consider your property, the neighborhood's special characteristics that surround that property and the compatibility of your proposal with that neighborhood. The purpose is to help you understand your neighborhood before you begin the design process with your architect/designer/builder or begin any formal process with the City of Los Altos. Please note that this worksheet must be submitted with your 1<sup>st</sup> application.

The Residential Design Guidelines encourage neighborhood compatibility without necessarily forsaking individual taste. Various factors contribute to a design that is considered compatible with a surrounding neighborhood. The factors that City officials will be considering in your design could include, but are not limited to: design theme, scale, bulk, size, roof line, lot coverage, slope of lot, setbacks, daylight plane, one or two-story, exterior materials, landscaping et cetera.

It will be helpful to have a site plan to use in conjunction with this worksheet. Your site plan should accurately depict your property boundaries. The best source for this is the legal description in your deed.

<u>Photographs of your property and its relationship to your neighborhood (see below)</u> will be a necessary part of your first submittal. Taking photographs before you start your project will allow you to see and appreciate that your property could be within an area that has a strong neighborhood pattern. The photographs should be taken from across the street with a standard 35mm camera and organized by address, one row for each side of the street. Photographs should also be taken of the properties on either side and behind your property from on your property.

This worksheet/check list is meant to help *you* as well as to help the City planners and Planning Commission understand your proposal. Reasonable guesses to your answers are acceptable. The City is not looking for precise measurements on this worksheet.

Project Address_	582	Glen	Alto	Drive		
Scope of Project:	Additio	on or Re	model_		_or New Home	<b>X</b>
Age of existing h	ome if t	his proj	ject is to	be an a	ddition or remode	1?
Is the existing ho	ouse list	ed on tl	ne City's	s Histori	c Resources Inver	tory?

582 GLEN ALTO DR.

Date:

#### What constitutes your neighborhood?

There is no clear answer to this question. For the purpose of this worksheet, consider first your street, the two contiguous homes on either side of, and directly behind, your property and the five to six homes directly across the street (eight to nine homes). At the minimum, these are the houses that you should photograph. If there is any question in your mind about your neighborhood boundaries, consider a radius of approximately 200 to 300 feet around your property and consider that your neighborhood.

#### Streetscape

#### 1. Typical neighborhood lot size\*:

Lot area: 10000 square feet Lot dimensions: Length  $12^{5}$  feet Width 20 feet If your lot is significantly different than those in your neighborhood, then note its: area\_\_\_\_\_, length\_\_\_\_\_, and width\_\_\_\_\_.

## 2. Setback of homes to front property line: (Pgs. 8-11 Design Guidelines)

Existing front setback if home is a remodel?\_\_\_\_\_ What % of the front facing walls of the neighborhood homes are at the front setback 100 % Existing front setback for house on left 25 ft./on right 26 ft. Do the front setbacks of adjacent houses line up? 25

# 3. Garage Location Pattern: (Pg. 19 Design Guidelines)

Indicate the relationship of garage locations in your neighborhood\* only on your street (count for each type) Garage facing front projecting from front of house face \_\_\_\_\_ Garage facing front recessed from front of house face \_\_\_\_\_ Garage in back yard \_\_\_\_\_ Garage facing the side \_\_\_\_\_ Number of 1-car garages \_\_; 2-car garages \_\_; 3-car garages \_\_\_

PAGE 2

582 GLEN ALTO DR.

Date:

#### 4. Single or Two-Story Homes:

What % of the homes in your neighborhood\* are: One-story 17Two-story 83

#### 5. Roof heights and shapes:

Is the overall height of house ridgelines generally the same in your neighborhood\*? \_\_\_\_\_\_\_ Are there mostly hip [O], gable style \_\_\_\_\_\_, or other style [O] roofs\*? Do the roof forms appear simple \_\_\_\_\_\_ or complex \_\_[O] ? Do the houses share generally the same eave height <u>DO</u>?

#### 6. Exterior Materials: (Pg. 22 Design Guidelines)

What siding materials are frequently used in your neighborhood\*?

What roofing materials (wood shake/shingle, asphalt shingle, flat tile, rounded tile, cement tile, slate) are consistently (about 80%) used?

If no consistency then explain: wood shake, comp, & cohcrete all present

#### 7. Architectural Style: (Appendix C, Design Guidelines)

2 2 2 2 22 22 22

Does your neighborhood\* have a <u>consistent</u> identifiable architectural style? **Q** YES X NO

Type? <u>O</u> Ranch <u>O</u> Shingle <u>O</u> Tudor <u>O</u> Mediterranean/Spanish <u>O</u> Contemporary <u>O</u> Colonial <u>O</u> Bungalow <u>O</u> Other

PAGE 3

582 GLEN ALTO DR.

Date:

9.

8. Lot Slope: (Pg. 25 Design Guidelines)

Does your property have a noticeable slope? No What is the direction of your slope? (relative to the street) slightly up Is your slope higher O lower same O in relationship to the neighboring properties? Is there a noticeable difference in grade between your property/house and the one across the street or directly behind? Landscaping: Are there any frequently used or typical landscaping features on your street (i.e. big trees, front lawns, sidewalks, curbs, landscape to street edge, etc.)? NO How visible are your house and other houses from the street or back neighbor's property? VISIBLE Are there any major existing landscaping features on your property and how is the unimproved public right-of-way developed in front of your property (gravel, dirt, asphalt, landscape)? Unimproved

## 10. Width of Street:

What is the width of the roadway paving on your street in feet?  $\frac{Approx}{NO}$  40 Is there a parking area on the street or in the shoulder area?  $\frac{NO}{D}$ Is the shoulder area (unimproved public right-of-way) paved, unpaved, gravel, landscaped, and/or defined with a curb/gutter? <u>Uhphued</u>

PAGE 4

582 GLEN ALTO DR.

Date:

#### 11. What characteristics make this neighborhood\* cohesive?

Such as roof material and type (hip, gable, flat), siding (board and batten, cement plaster, horizontal wood, brick), deep front yard setbacks, horizontal feel, landscape approach etc.:

None

#### **General Study**

a de la companya de l

A. Have major visible streetscape changes occurred in your neighborhood? YES **D** NO

B. Do you think that most (~ 80%) of the homes were originally built at the same time?  $\Box$  YES  $\checkmark$  NO

- C. Do the lots in your neighborhood appear to be the same size?
- D. Do the lot widths appear to be consistent in the neighborhood?
- E. Are the front setbacks of homes on your street consistent (~80% within 5 feet)?
- F. Do you have active CCR's in your neighborhood? (p.36 Building Guide) **D** YES **X** NO
- G. Do the houses appear to be of similar size as viewed from the street? YES X NO
- H. Does the new exterior remodel or new construction design you are planning relate in most ways to the prevailing style(s) in your existing neighborhood?



PAGE 5

Address: 582 GLENALTO DR. Date:

# Summary Table

Please use this table to summarize the characteristics of the houses in your immediate neighborhood (two homes on either side, directly behind and the five to six homes directly across the street).

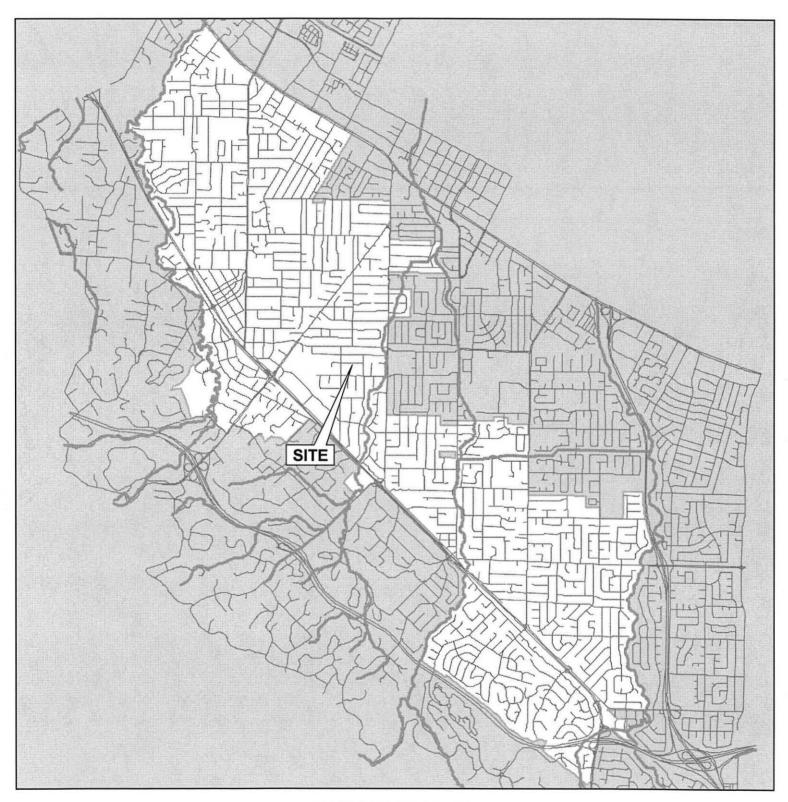
Address	Front setback	Rear setback	Garage location	One or two stories	Height	Materials	Architecture (simple or complex)
582 6)en Alto	25		r 154 font	Ohe	16	board & batt Shingle	Simple
594	25	?	left fort	OLE	17	Stucco/cement	Simple
595	25	?	left fort	one	16	sbar /siding	Simple
503	25	?	left front	2	27	5-1000 /comp	simple
571	25	?	left fourt	ohe	16 Ft	board/bott Staingle	Simple
568	25	?	left front	- ane	16 Ft	Stuce o/comp	Simple
						P	/

# Neighborhood Compatibility Worksheet

\* See "What constitutes your neighborhood", (page 2).

# **TTACHMENT C**

# AREA MAP



# **CITY OF LOS ALTOS**

APPLICATION:14-SC-43APPLICANT:M. Kansky / 582 Glen Alto, LLCSITE ADDRESS:582 Glen Alto Drive



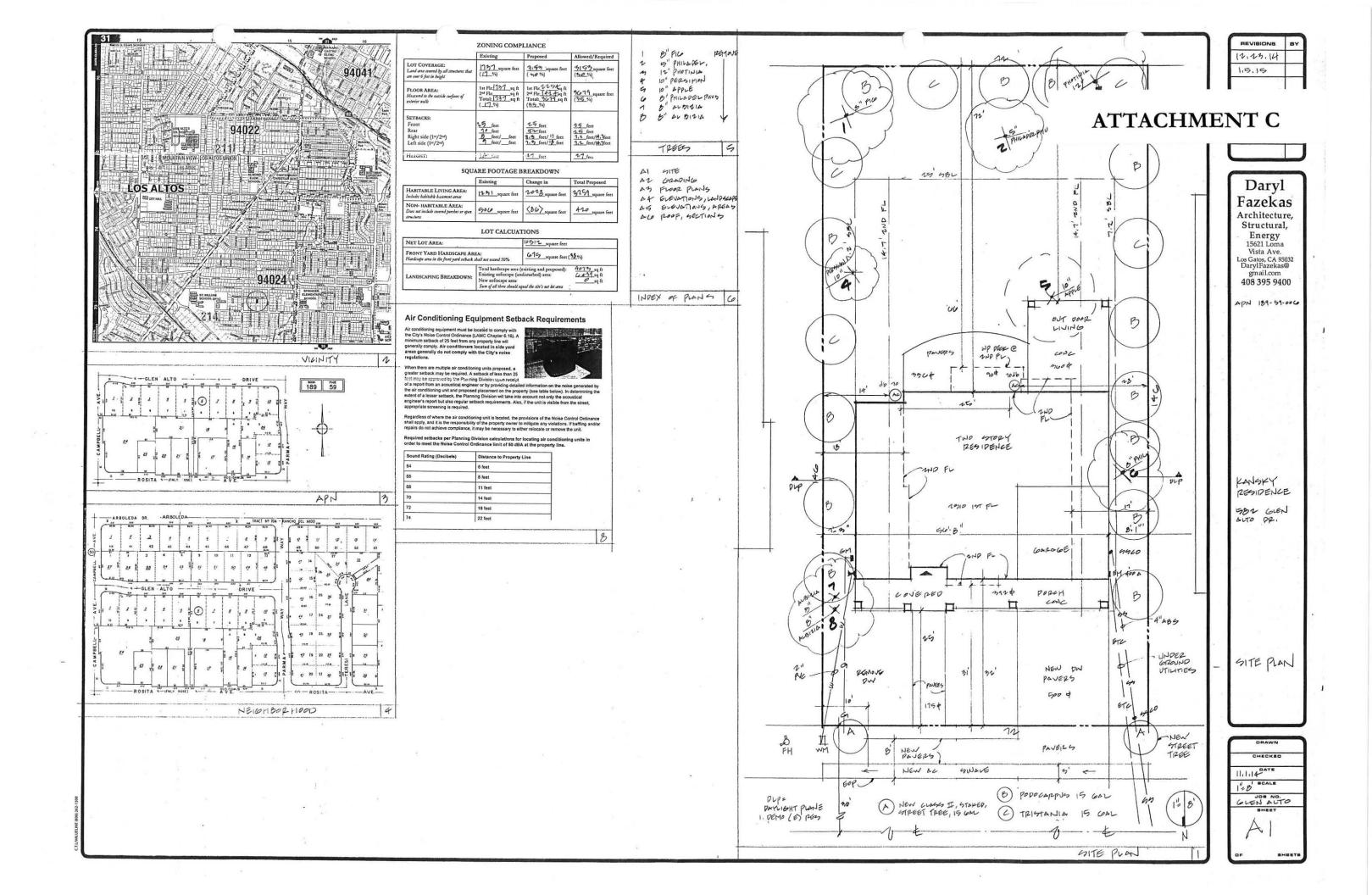
Not to Scale

VICINITY MAP

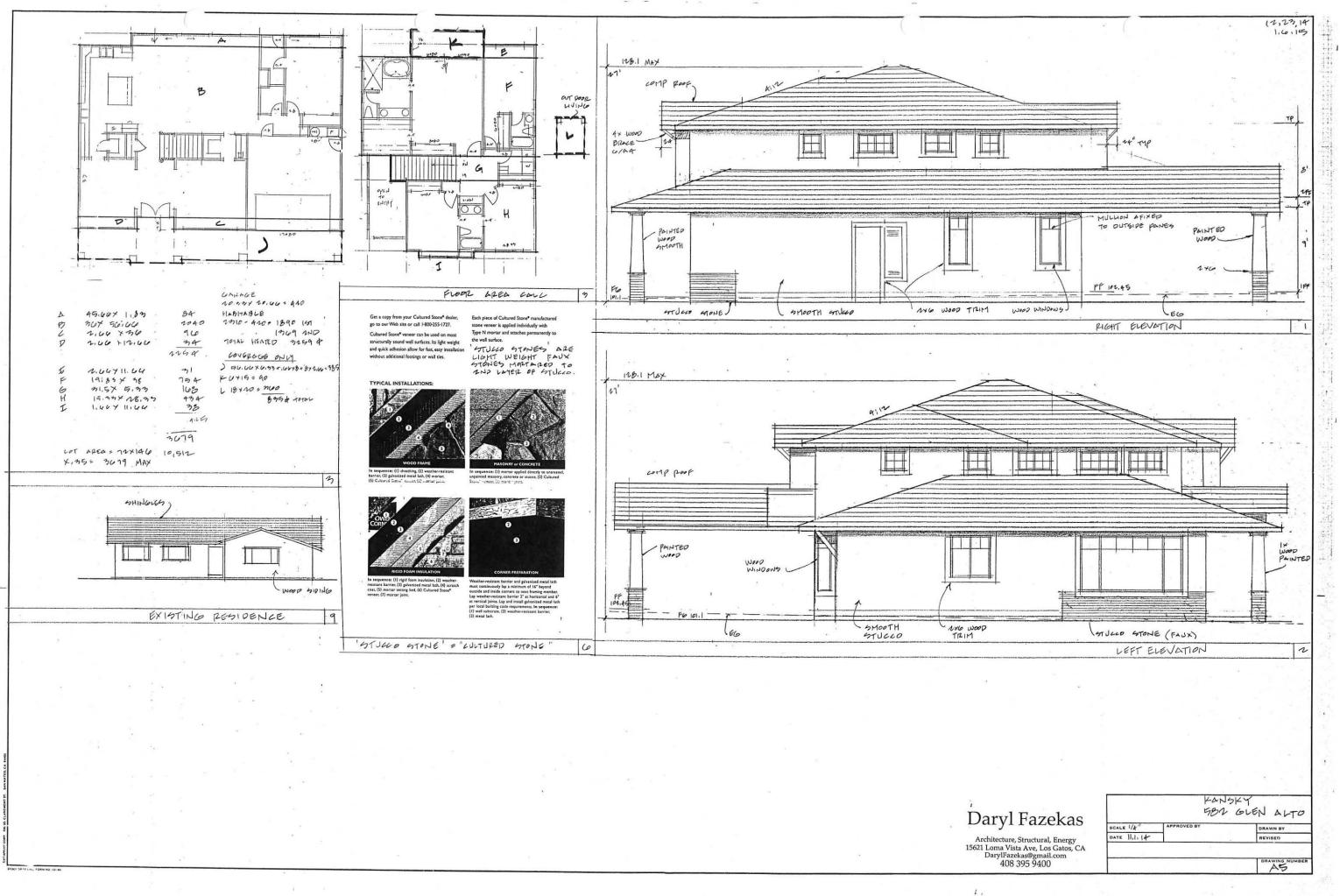


# **CITY OF LOS ALTOS**

APPLICATION:14-SC-43APPLICANT:M. Kansky / 582 Glen Alto, LLCSITE ADDRESS:582 Glen Alto Drive







# David Kornfield

From:john germano <</th>Sent:Monday, FebruaTo:David KornfieldSubject:project at 582 G

john germano <zephyrvista@yahoo.com> Monday, February 09, 2015 1:20 PM David Kornfield project at 582 Glen Alto Drive **TACHMENT D** 

msg to David Kornfield, City of Los Altos

Re: project at 582 Glen Alto Drive

We live at 568 Glen Alto.

We appreciate a number of accommodations made by the applicant, Mr. Matt Kansky. Most notably he removed from the plans a rather large roof covering an outdoor patio as well as the rear balcony on the second floor. This provides us with better light, privacy, and views of the sky from our primary living area which is on that side of our lot.

In the process of changes the house moved towards the rear of the lot by three feet. This still has a negative impact on our light and views of the sky and distant tree tops. Moving it forward three feet to where it had been planned would remedy this and would also be better for both our and the new homeowners' privacy.

Another area of concern is the placement of two air conditioners on the side of the lot facing us, where there had not been any on the prior plan. We are very worried about the noise they will generate. Their fans will never run at the same speed and this will create a "sing-song" (e.g., an irritating modulation of sound). We like to open our windows for fresh air, especially during the summer, and would like peace and quiet. We ask that at a minimum the one towards the rear of the house be moved farther away from us.

We hope the movement of the house three feet forward and the change in A/C placement can be accommodated.

John Germano & Rosemary Arca